

India Meteorological Department (Ministry of Earth Sciences)

BULLETIN NO. 92 (ARB/01/2023)

TIME OF ISSUE: 0845 HOURS IST DATED: 18.06.2023

FROM: INDIA METEOROLOGICAL DEPARTMENT (FAX NO. 24643965/24699216/24623220)

TO: CONTROL ROOM, NDM, MINISTRY OF HOME AFFAIRS (FAX.NO. 23093750)

CONTROL ROOM NDMA (FAX.NO. 26701729)

CABINET SECRETARIAT (FAX.NO.23012284, 23018638)

PS TO HON'BLE MINISTER FOR S & T AND EARTH SCIENCES (FAX NO.23316745)

SECRETARY, MOES (FAX NO. 24629777)

H.Q. (INTEGRATED DEFENCE STAFF AND CDS) (FAX NO. 23005137/23005147)

DIRECTOR GENERAL, DOORDARSHAN (23385843)

DIRECTOR GENERAL, AIR (23421105, 23421219)

PIB MOES (FAX NO. 23389042)

UNI (FAX NO. 23355841)

D.G. NATIONAL DISASTER RESPONSE FORCE (NDRF) (FAX NO. 26105912, 2436 3260)

DIRECTOR, PUNCTUALITY, INDIAN RAILWAYS (FAX NO. 23388503)

CHIEF SECRETARY, RAJASTHAN (FAX NO. 0141-2227114)

CHIEF SECRETARY, MADHYA PRADESH (FAX NO. 755-2441076)

CHIEF SECRETARY, GUJARAT (FAX NO. 079-23250305)

CHIEF SECRETARY, DAMAN & DIU (FAX NO. 0260-2230775)

CHIEF SECRETARY, DADRA & NAGAR HAVELI (FAX NO. 0260-2645466)

Sub: Depression (Remnant of Cyclonic Storm 'Biparjoy') over central parts of South Rajasthan & neighbourhood

The Depression (Remnant of Cyclonic Storm 'Biparjoy') over central parts of South Rajasthan & neighbourhood moved east-northeastwards with a speed of 10 kmph during past 6-hours, and lay centered at 0530 hours IST of today, the 18th June, 2023 over the same region near latitude 26.1°N and longitude 73.3°E, about 40 km east-southeast of Jodhpur.

It is very likely to continue to move east-northeastwards and maintain the intensity of Depression during next 12 hours.

Warnings:

(i) Heavy Rainfall Warning (Gujarat, Rajasthan and Madhya Pradesh):

- Light to moderate rainfall at most places is likely with isolated heavy to very heavy rainfall over Southwest Rajasthan on 18th June.
- Light to moderate rainfall at most places is likely with isolated heavy to extremely heavy rainfall over **Southeast Rajasthan** on 18th June and isolated heavy to very heavy rainfall on 19th June.
- Light to moderate rainfall at most places is likely with isolated heavy rainfall over **Northeast Rajasthan** on 18th and isolated heavy to very heavy rainfall on 19th June.
- Light to moderate rainfall at most places is likely with isolated heavy to very heavy rainfall over **West Madhya Pradesh** on 19th June.

 Light to moderate rainfall at many places is likely with isolated heavy rainfall over North Gujarat Region on 18th June.

(ii) Wind warning:

Wind Warning for Rajasthan and adjoining North Gujarat

 Squally wind speed reaching 40-50 kmph gusting to 60 kmph is very likely till evening of 18th June over South Rajasthan and adjoining areas of North Gujarat and decrease thereafter becoming strong wind speed reaching 25-35 kmph gusting to 45 kmph thereafter over East Rajasthan and adjoining areas till morning of 19th June.

(iii) Damage expected over south Rajasthan and adjoining areas of Districts of North Gujarat during next 12 hours:

- Inundation of low lying areas.
- Reduction in visibility causing difficulty in surface transport in heavy rain
- Some breaches in Kutcha road due to flooding.
- Damage to loose / unsecured structures.
- Minor damage to Banana, papaya, drumstick trees and horticultural crops.

(iv) Action suggested:

- Avoid staying in low lying areas which could be inundated due to heavy rain.
- Protect solar panels etc. from damage due to strong winds & lightning.
- > Stay indoors, close windows & doors and avoid travel, if possible, during thunderstorms& gusty winds.
- Take safe shelters; do not take shelter under trees.
- Keep away from all the objects that conduct electricity during thunderstorm.
- Adventure activities & tourism trips may be avoided.

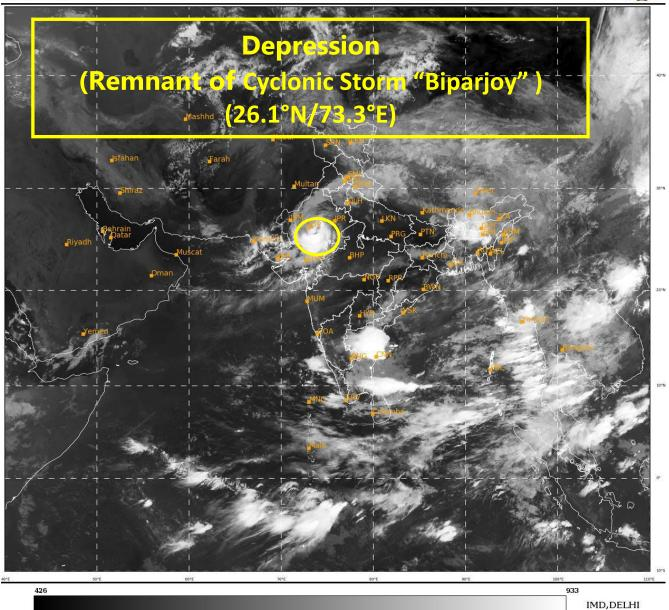
The system is under continuous surveillance and the next message will be issued at 1130 hours IST of today, the 18th June, 2023.

(Ananda Kumar Das) Scientist F, Cyclone Warning Division, New Delhi

Copy to: ACWC Mumbai/ CWC Ahmedabad/MC Jaipur/MC Bhopal/RMC Nagpur

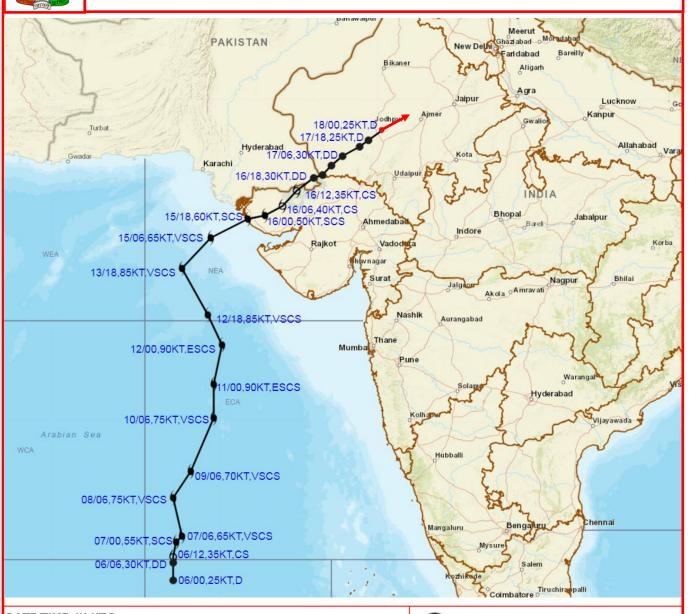
LEGEND: Heavy Rainfall: 64.5 to 115.5mm, Very Heavy Rainfall: 115.6 to 204.4mm Most Places: more than 76% of total stations, Isolated Places: Less than 25% of total







OBSERVED AND FORECAST TRACK OF DEPRESSION (REMANANT OF CYCLONIC STORM BIPARJOY) OVER CENTRAL PARTS OF SOUTH RAJASTHAN AND NEIGHBOURHOOD BASED ON 0000 UTC (0530 IST) OF 18TH JUNE 2023.



DATE/TIME IN UTC IST=UTC + 0530

L: LOW PRESSURE AREA

WML: WELL MARKED LOW PRESSURE AREA

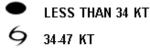
D: DEPRESSION (17-27 KT)

DD: DEEP DEPRESSION (28-33 KT) CS: CYCLONIC STORM (34-47 KT) SCS: SEVERE CYCLONIC STORM (48-63KT)

VSCS: VERY SEVERE CYCLONIC STORM (64-89 KT)

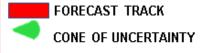
ESCS: EXTREMELY SEVERE CYCLONIC STORM (90-119 KT)

Sucs: Super cyclonic Storm (≥ 120 KT)

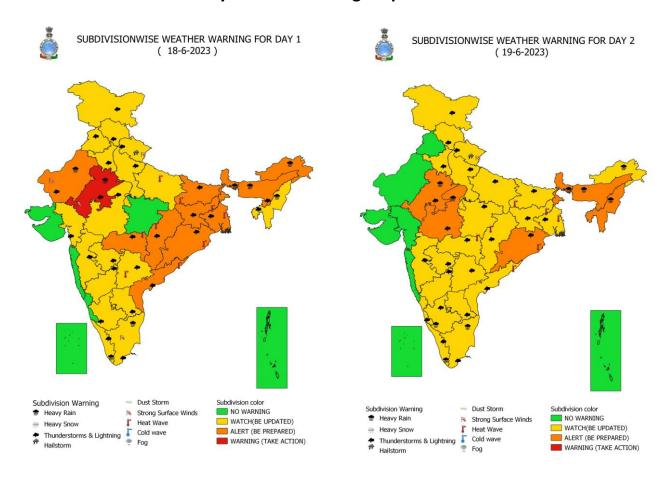




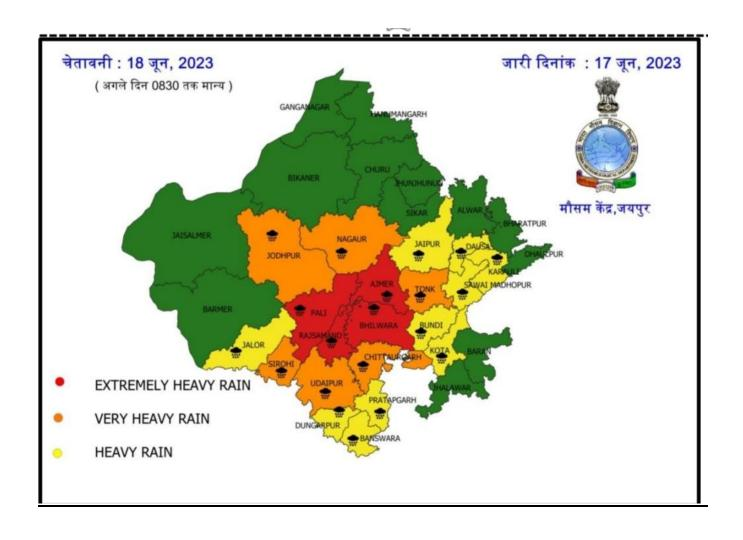




All India Heavy Rainfall Warning Maps for 18th & 19th June



District-wise Heavy Rainfall Warning Maps for 18th June for Rajasthan



24 hours Outlook for the Flash Flood Risk (FFR) till 0530 IST of 19-06-2023

Moderate flash flood risk likely over few watersheds & neighbourhoods of East Rajasthan, West Rajasthan and Gujarat Region Met Subdivisions during next 24 hours.

Surface runoff/ Inundation may occur at some fully saturated soils & low-lying areas over Area of Concern as shown in map due to expected rainfall occurrence in next 24 hours rainfall occurrence in next 24 hours

